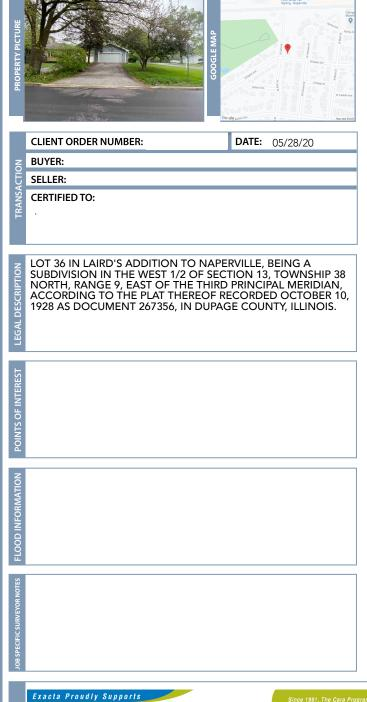
## **EXACTA** LAND SURVEYORS, LLC PROPERTY ADDRESS SURVEY NUMBER 2005.5019 214 N LAIRD STREET, NAPERVILLE, ILLINOIS 60540 PurrFurred Pet Styling - Naperville

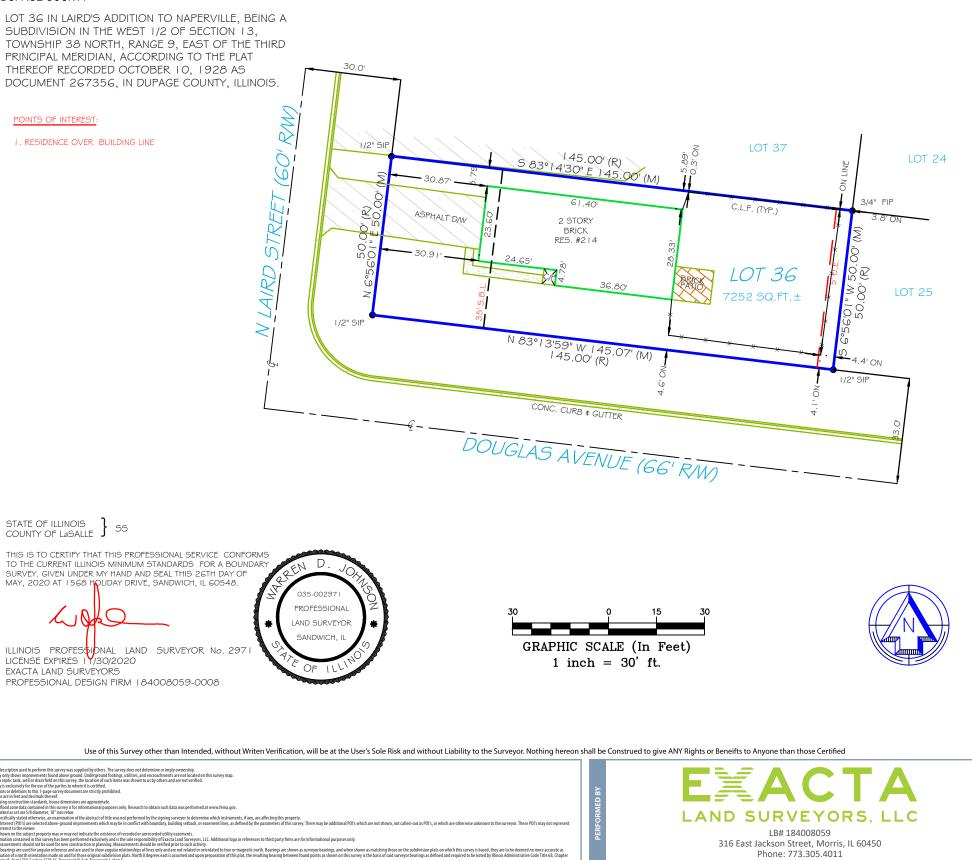


## 2005.5019 BOUNDARY SURVEY DUPAGE COUNTY

LOT 36 IN LAIRD'S ADDITION TO NAPERVILLE. BEING A SUBDIVISION IN THE WEST 1/2 OF SECTION 13, TOWNSHIP 38 NORTH, RANGE 9, EAST OF THE THIRD PRINCIPAL MERIDIAN, ACCORDING TO THE PLAT THEREOF RECORDED OCTOBER 10, 1928 AS DOCUMENT 267356, IN DUPAGE COUNTY, ILLINOIS.

## POINTS OF INTEREST

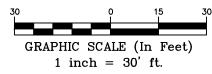
I. RESIDENCE OVER BUILDING LINE



ILLINOIS PROFES<mark>SID</mark>NAL LAND SURVEYOR No. 297 I LICENSE EXPIRES I 1/30/2020 EXACTA LAND SURVEYORS PROFESSIONAL DESIGN FIRM 184008059-0008

STATE OF ILLINOIS COUNTY OF LASALLE

Light





UNETVYES: CULUES CREMENT HORES BOUNDARY LINE STRUCTURE STRUCTURE	
EASEM	UNE OWNEY THE UNE UNK OF WALL OR PARTY WALL WALL OR PARTY WALL WOOD FIRED ENT
9148015:;	
•	CONTRALSE CORRECTOR AND AND A CONTRALSE COR AND AND A CONTRALSE OF DELTA & MANAGER COMMON COMBENT & THEE COMMON FORM THE UTLINY OR UNIT FOLE CONTRALS MOMENT & UTLINY OR UNIT FOLE CONTRALS MOMENT & WELL EXEMPTION
(C) (P) (F)	CALCULATED DEED
(C) (D) (F) (M) (P) (R) (S) A.S.B.L	FIELD MEASURED PLAT SURVEY ACCESSORY SETBACK LINE AR COMPTONING BLOCK CONNER BLOCK CONNER BLOCK CONNER BLOCK CONNER BLOCK CONNER BLOCK AND BLOCK AND AND BLOCK AND AND AND AND AND AND AND AND AND AND
A/C B.C. B.F.P. B.R.L. B.R.L.	AIR CONDITIONING BLOCK CORNER BACKFLOW PREVENTOR BEARING REFERENCE BUILDING PECTRONUME
BLDG. BLK. BM	BUILDING RED INCLIDE LINE BAY/BOX WINDOW BUILDING BLOCK BENCHMARK BASEMENT
BSMT. C	BASEMENT CURVE CONCRETE PLOCK CONCRETE PLOCK CONCRETE VALLEY GUTTER CONCRETE VALLEY GUTTER CONCRETE VALLEY GUTTER CONCRETE VALLEY GUTTER CONCRETE VALLEY CONCRETE CONCRETE CONCRETE CONCRETE CONCRETE CONCRETE DORHER DEVELOPMENT CONCRETE DORHER DEVELOPMENT CONCRETE
C.L.F. C.O. C.V.G. C/L C/P C/S CATY CH CHIM. CONC. COR.	CLEAN OUT CONCRETE VALLEY GUTTER CENTER LINE COVERED PORCH
C/S CATV CH CHIM. CONC	CONCRETE STAD CABLE TV RISER CHORD BEARING CHIMNEY CONCRETE
COR. CS/W D.F. D.H. D.H.	CORNER CONCRETE SIDEWALK DRAIN FIELD DRILL HOLE
D/W E.O.W. ELEV. EM ENCL.	UPANIN PELD DENALLA DENAL HOLE PRILL HOLE DENAL HOLE ELEVATION ELE
ENT. EUB E.E.	ENCLOSURE ENTRANCE ELECTRIC UTILITY BOX FINISHED FLOOR
F.O.P. F/DH FCM FIP	EDGE OF PAVEMENT FOUND DRILL HOLE FND. CONCRETE MONUMENT FOUND IRON PIPE
FIPC FIR FIRC FN	FOUND IKON PIPE & CAP FOUND IKON ROD FOUND IKON ROD & CAP FOUND NAIL FOUND NAIL
FN&D FND. FPKN FPKN&D FRRSPK	FOUND FAILE AND DISC FOUND PARKER-KALON NAIL FOUND PK NAIL & DISC FOUND RAILROAD SPIKE GARAGE GARAGE
GAR. GM ID. ILL.	GARAGE GAS METER GAS METER IDENTIFICATION ILLECIPLE INSTRUMENT INTERSECTION
INST. INT. L LB#	INSTRUMENT INTERSECTION LENGTH LICENSE # - BUSINESS LICENSE # - SURVEYOR MAP BOOK
LS# M.B. M.E.S. M.F.	LICENSE # - SURVEYOR MAP BOOK MITERED END SECTION METAL FENCE
MES MH N.R. N.T.S. NAVD88	MITERED END SECTION MANHOLE NON RADIAL NOT TO SCALE
NGVD29	LIGHESE AF SURVEYOR MERCLENESE AF SURVEYOR METALENESE MITERDE PROSECTION MAINGUE NOTTO SCALE NORTH ALMESICAN VERTICAL DATUM OF 1928 VERTICAL AUTUM OF 1928 VERTICAL DATUM OF 1928 ON CONCRETE SLAB ON CONCRETE SLAB
0.C.9. 0.G. 0.R.B 0.R.V. 0/A 0/S 0/F	ON GROUND OFFICIAL RECORD BOOK OFFICIAL RECORD VOLUME OVERALL
OHL	OFFSET OUTSIDE OF SUBJECT PARCEL OVERHANG OVERHEAD LINES
ON P.B. P.C. P.C.C.	INSIDE OF SUBJECT PARCEL PLAT BOOK POINT OF CURVATURE POINT OF COMPOUND CURVATURE
P.C. P.C.C. P.C.P. P.L. P.O.B. P.O.C. P.P.	PERMANENT CONTROL POINT POINT OF INTERSECTION POINT OF BEGINNING POINT OF COMMENCEMENT
P.R.C. P.R.M. P.T. P/F	INSIDE OF SUBJECT PARCEL PLAT BOOK PLAT BOOK PLAT BOOK PERMANENT CONFOUND CURVATURE PERMANENT CONTROL POINT POINT OF AND PLATERSECTION POINT OF PLATERSECTION PLATERSECTION PLATERSECTION
PG. PLS PLT PSM	PAGE PROFESSIONAL LAND SURVEYOR PLANTER PROFESSIONAL
r r.p. r/w	PROFESSIONAL LAND SUKVEYOR PLANTER PROFESSIONAL SURVEYOR AND MAPPER RADIUS or RADIAL RADIUS ON RADIAL RIGHT OF WAY
RES. RGE. S.B.L. S.C.L. S.T.L. S.W. S/GD	RESIDENCE RANGE SET BACK LINE SURVEY CLOBURE LINE SURVEY TIE LINE SEAWALL SET GLUE DISC
S/W	SIDEWALK
SEC. SEP. SEW. SIRC	SECTION
SN&D SQ.FT. STY.	SEPTIC TANK SEWER SET IRON ROD & CAP SET IRON ROD & CAP SOURCE FEET SOURCE FEET SOURCE FEET TO P OF SAMS TO P OF SOURCE TO P OF SAMS TO P OF SOURCE TO P OF SOURCE TO P OF SOURCE TELEPHONE FACILITIES TOWNSHIP TRANSFORMER TYPICAL
T.O.B. TBM TEL. TWP	TOP OF BANK TEMPORARY BENCHMARK TELEPHONE FACILITIES TOWNSHIP
TX TYP. U.R. UG UR	
V.F. W.F. W/C W/F	UTILITY RISER UNDERGROUND UTILITY RISER VINYL FENCE WODEN FENCE WITNERS CORNER WATER METER/VALVE BOX WATER METER/VALVE ACCESS E BASEMENT
WM WV A.E.	WATER METER/VALVE BOX WATER VALVE ACCESS EASEMENT ANCHOR EASEMENT
C.M.E. C.U.E. D.E. D.I.F	CANAL MAINTENANCE ESMT. COUNTY UTILITY ESMT. DRAINAGE EASEMENT DRAINAGE AND UTILITY ESMT.
ESMT. I.E./E.E. IRR.E. L.A.E. L.B.E.	EAGEMENT INGRESS/EGRESS ESMT. IRRIGATION EAGEMENT LIMITED ACCESS ESMT. LANDGCAPE RUBERD EGATE
L.B.E. L.E. L.M.E.	LANDOLATE BUPPER ESMT. LANDSCAPE ESMT. LAKE OR LANDSCAPE MAINTENANCE EASEMENT MAINTENANCE FAGEMENT
M.E. P.U.E. R.O.E. S.W.E. S.W.M.E.	PUBLIC UTILITY EASEMENT ROOF OVERHANG ESMT. SIDEWALK EASEMENT STORM WATER
T.U.E. U.E.	WATER WATER VALVE BOX WATER VALVE WATER VALVE WATER VALVE CANLE MANTERENT ANCHOR RASEMENT COUNT VITUTY ESMT. DOWNANCE EASEMENT EASEMENT INGREBS/EGRESS ESMT. INGREBS/EGRESS ESMT. INGREBS/EGRESS ESMT. INGREBS/EGRESS ESMT. INGREBS/EGRESS ESMT. INDRCA/ERENT WAINTEN/NCE LASEMENT PUBLIC UTILITY LASEMENT ROOF OVERHANG ESMT. SOFWALK LASEMENT MAINTEN/NCE LASEMENT BODWALK LASEMENT MAINTEN/NCE LASEMENT MAINTEN/NCE LASEMENT INCONCIDENCE/INCONCIDENCE/INCOMENT INCONCIDENCE/INCOMENT INCONCIDENCE/INCOMENT INCONCIDENCE/INCOMENT INCONCIDENCE/INCOMENT INCONCIDENCE/INCOMENT INCONCIDENCE/INCOMENT INCONCIDENCE/INCONCIDENCE

SURVEYOR'S LEGENI