Final Landscape Plan

BAUER PLACE - PHASES 2 & 3

Naperville, Illinois

July 21, 2017

CONSULTANTS:



LANDSCAPE ARCHITECT:

GARY R. WEBER ASSOCIATES, INC 212 SOUTH MAIN STREET WHEATON, ILLINOIS 60187



CIVIL ENGINEER:

CEMCON, LTD.
2280 WHITE CIRCLE, #100
AURORA, IL 60502

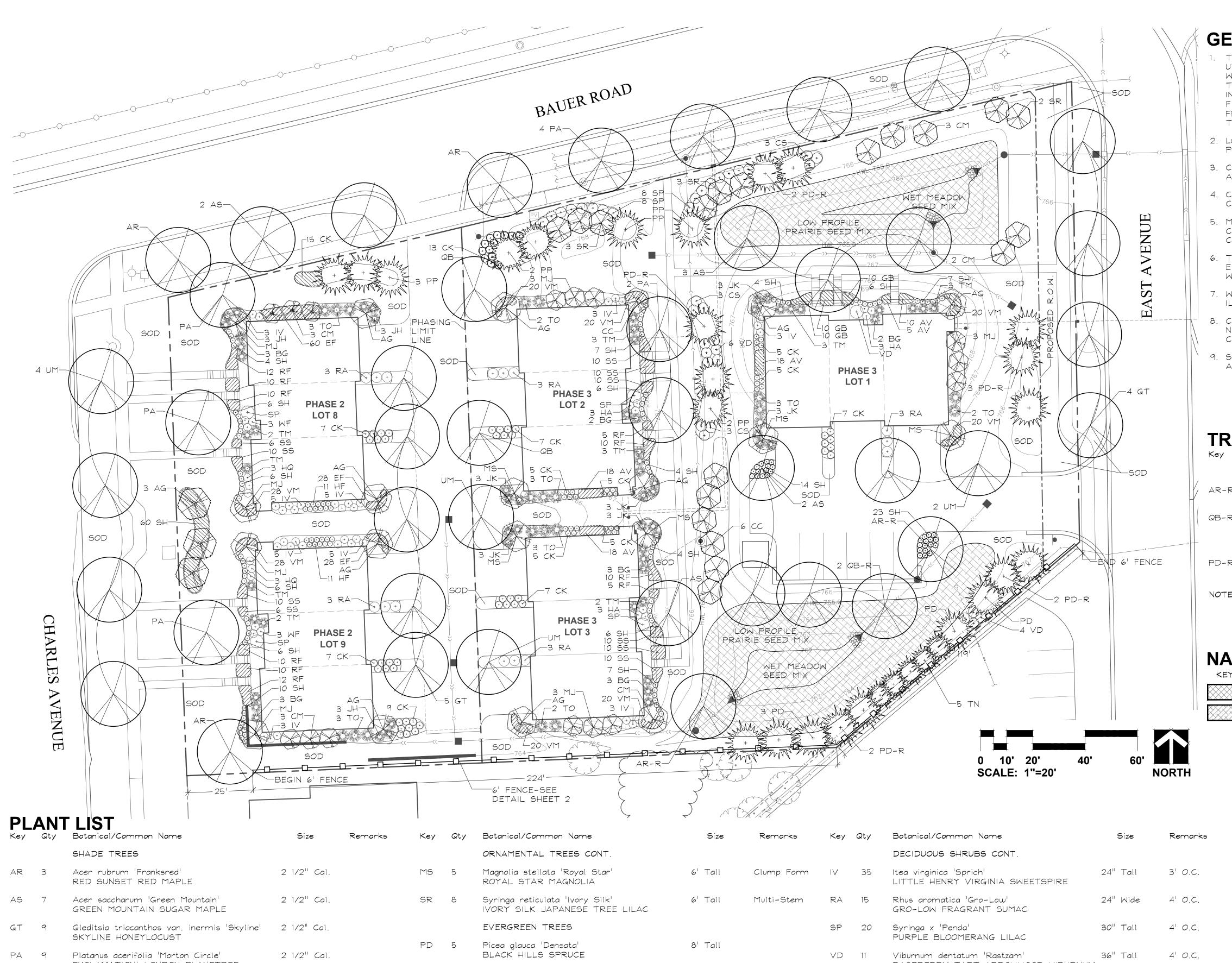


LOCATION MAP

SCALE: 1"=200'

INDEX OF SHEETS

SHEET NO.	DESCRIPTION
0	COVER SHEET
1	FINAL LANDSCAPE PLAN
2	TREE PRESERVATION PLAN
3	LANDSCAPE SPECIFICATIONS



GENERAL NOTES

- TREES SHALL BE INSTALLED A MINIMUM OF FIVE (5) FEET HORIZONTALLY FROM UNDERGROUND ELECTRICAL FEEDERS, SANITARY SEWERS, SANITARY SERVICES, WATER MAINS, AND WATER SERVICES. TREES SHALL BE INSTALLED A MINIMUM OF TEN (10) FEET HORIZONTALLY FROM UTILITY STRUCTURES AND APPURTENANCES, INCLUDING, BUT NOT LIMITED TO, MANHOLES, VALVE VAULTS, VALVE BOXES AND FIRE HYDRANTS. NO TREES, SHRUBS OR OBSTACLES WILL BE ALLOWED 10' IN FRONT OF, 5' ON THE SIDES, AND 7' TO THE REAR OF THE ELECTRICAL TRANSFORMER.
- 2. LOCATION OF TREES MAY REQUIRE ADJUSTMENT BASED ON FINAL ENGINEERING
- 3. CONTRACTOR SHALL VERIFY UNDERGROUND UTILITY LINES AND IS RESPONSIBLE FOR ANY DAMAGE.
- 4. CONTRACTOR SHALL VERIFY ALL EXISTING CONDITIONS IN THE FIELD PRIOR TO CONSTRUCTION AND SHALL NOTIFY LANDSCAPE ARCHITECT OF ANY VARIANCE.
- 5. MATERIAL QUANTITIES SHOWN ARE FOR CONTRACTOR'S CONVENIENCE ONLY. THE CONTRACTOR MUST VERIFY ALL MATERIAL AND SUPPLY SUFFICIENT MATERIALS TO COMPLETE THE JOB PER PLAN.
- 6. THE LANDSCAPE ARCHITECT RESERVES THE RIGHT TO INSPECT TREES AND SHRUBS EITHER AT PLACE OF GROWTH OR AT SITE BEFORE PLANTING, FOR COMPLIANCE WITH REQUIREMENTS OF VARIETY, SIZE AND QUALITY.
- 7. WORK SHALL CONFORM TO AMERICAN STANDARD FOR NURSERY STOCK, STATE OF ILLINOIS HORTICULTURAL STANDARDS, AND LOCAL MUNICIPAL REQUIREMENTS.
- CONTRACTOR SHALL SECURE AND PAY FOR ALL PERMITS, FEES, AND INSPECTIONS NECESSARY FOR THE PROPER EXECUTION OF THIS WORK AND COMPLY WITH ALL CODES APPLICABLE TO THIS WORK.
- 9. SEE GENERAL CONDITIONS AND SPECIFICATIONS FOR LANDSCAPE WORK FOR ADDITIONAL REQUIREMENTS.

GARY R. WEBER ASSOCIATES, INC. LAND PLANNING ECOLOGICAL CONSULTING LANDSCAPE ARCHITECTURE 212 SOUTH MAIN STREET WHEATON, ILLINOIS 60187

CLIENT / APPLICANT: OAK CREEK CAPITAL PARTNERS, LLC P.O. BOX 716

PHONE: 630-668-7197

ST. CHARLES, ILLINOIS 60174

CIVIL ENGINEER: CEMCON, LTD.

2280 WHITE OAK CIRCLE, SUITE 100 AURORA, ILLINOIS 60502-9675

TRANSPLANTED TREE LIST

Key Qty Botanical/Common Name

SHADE TREES

AR-R 2 Acer rubrum 'Franksred'

RED SUNSET RED MAPLE QB-R 2 Quercus bicolor

EVERGREEN TREES

SWAMP WHITE OAK

PD-R 10 Picea glauca 'Densata' BLACK HILLS SPRUCE

NOTE: PLANT LABELS ENDING WITH "-R" ARE TRANSPLANTED FROM PHASE 2 EAST BUFFER.

NATURALIZED AREA LEGEND

0.03 AC. WET MEADOW SEED MIX

LOW PROFILE 0.14 AC.

E PRAIRIE SEED 1	\forall I \times		
lame	Size	Remarks	
NDCOVERS AND C	ORNAMENTAL GRASSE	S	
			i

CITY PROJECT NUMBER: #17-1000067

	7.21.2017
	7.06.2017
	6.29.2017
IONS	

DATE	5.10.17
PROJECT NO.	JE1508
DRAWN	GFB
CHECKED	JCT
SHEET NO.	
4 0 5	- 0

PLAN	T LIST					5									
Key Qty		Size	Remarks	Key Qty	Botanical/Common Name	Size	Remarks	Key Qty	Botanical/Common Name	Size	Remarks	Key Qty	Botanical/Common Name	Size	Remarks
	SHADE TREES				ORNAMENTAL TREES CONT.				DECIDUOUS SHRUBS CONT.				PERENNIALS, GROUNDCOVERS AND ORNA	MENTAL GRAS	3SES
AR 3	Acer rubrum 'Franksred' RED SUNSET RED MAPLE	2 1/2" Cal.		MS 5	Magnolia stellata 'Royal Star' ROYAL STAR MAGNOLIA	6' Tall	Clump Form	IV 35	Itea virginica 'Sprich' LITTLE HENRY VIRGINIA SWEETSPIRE	24" Tall	3' O.C.	AV 69	Astilbe chinensis 'Vision In Pink' VISION IN PINK ASTILBE	#1	18" O.C.
AS 7	Acer saccharum 'Green Mountain' GREEN MOUNTAIN SUGAR MAPLE	2 1/2" Cal.		SR 8	Syringa reticulata 'Ivory Silk' IVORY SILK JAPANESE TREE LILAC	6' Tall	Multi-Stem	RA 15	Rhus aromatica 'Gro-Low' GRO-LOW FRAGRANT SUMAC	24" Wide	4' O.C.	CK 10	Calamagrostis x acutiflora 'Karl Foerster' FEATHER REED GRASS	#1	24" O.C.
GT 9	Gleditsia triacanthos var. inermis 'Skyline' SKYLINE HONEYLOCUST	2 1/2" Cal.			EVERGREEN TREES	-1 - 		SP 20	Syringa x 'Penda' PURPLE BLOOMERANG LILAC	30" Tall	4' O.C.	EF 110	Euonymous fortunei var. 'Coloratus' PURPLELEAF WINTERCREEPER	#SP4	18" O.C.
PA 9	Platanus acerifolia 'Morton Circle' EXCLAMATION! LONDON PLANETREE	2 1/2" Cal.		PD 5	Picea glauca 'Densata' BLACK HILLS SPRUCE	8' Tall		VD 11	Viburnum dentatum 'Rastzam' RASPBERRY TART ARROWWOOD VIBURNUM	36" Tall 1	4' O.C.	GB 30	Geranium 'Brookside' BROOKSIDE GERANIUM	#1	18" O.C.
QB 2	Quercus bicolor SWAMP WHITE OAK	2 1/2" Cal.		PP 9 TN 5	Picea pungens 'Glauca' COLORADO BLUE SPRUCE Thuja occidentalis 'Nigra'	6' Tall 6' Tall		WF 6	Weigela florida 'Dark Horse' DARK HORSE WEIGELA	24" Tall	3' O.C.	HF 2:		#1	24" O.C.
UM 8	Ulmus 'Morton' ACCOLADE ELM	2 1/2" Cal.			DARK GREEN ARBORVITAE				EVERGREEN SHRUBS			RF 9	Rudbeckia fulgida 'Viette's Little Suzy' LITTLE SUZY BLACK-EYED SUSAN	#1	18" O.C.
	ORNAMENTAL TREES			TO 21	Thuja occidentalis 'Techny' TECHNY ARBORVITAE	4¹ Tall		BG 16	Buxus 'Glencoe' CHICAGOLAND GREEN BOXWOOD	24" Wide	3' O.C.	SS 9 <u>:</u>	Salvia superba 'East Friesland' EAST FRIESLAND SALVIA	#1	18" O.C.
AG 12	Amelanchier x grandiflora APPLE SERVICEBERRY	6' Tall	Clump Form	CS 9	DECIDUOUS SHRUBS Cornus sericea 'Farrow'	24" Tall	3' O.C.	JK 18	Juniperus chinensis 'Kallay's Compact' KALLAY'S COMPACT PFIZTER JUNIPER	24" Wide	4' O.C.	SH 18	Sporobolus heterolepis PRAIRIE DROPSEED	#1	24" O.C.
CC 7	Cercis canadensis EASTERN REDBUD	6' Tall	Multi-Stem		ARCTIC FIRE DOGWOOD			JH 9	Juniperus horizontalis 'Wiltoni' BLUE RUG JUNIPER	24" Wide	4' O.C.	VM 17	6 Vinca minor 'Dart's Blue' DART'S BLUE PERIWINKLE	#SP4	12" O.C.
CM 12	Cornus mas CORNELIANCHERRY DOGWOOD	6' Tall	Clump Form	HA 9	Hydrangea arborescens 'Annabelle' ANNABELLE HYDRANGEA	24" Tall	3' O.C.	TM 20	Taxus x media 'Densiformis' DENSE YEW	24" Wide	4' O.C.		MISC. MATERIALS		
MJ 13	Malus 'Jewelcole' RED JEWEL CRABAPPLE	6' Tall	Clump Form	HQ 6	Hydrangea quercifolia 'Pee Wee' PEE WEE OAKLEAF HYDRANGEA	24" Tall	3' O.C.					6	SHREDDED HARDWOOD BARK MULCH	C.Y.	ണ
	NED SERVE CINDALLE											4,19	7 SOD	S.Y.	811.
												3.	3 6' BOARD ON BOARD FENCE	L.F.	Know what's below. Call before you dig.

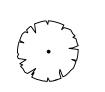
TREE PRESERVATION NOTES

- 1. 48" high snow fence or wood barriers shall extend to the dripline of the tree or tree mass whenever possible, shall be installed before construction begins, and should not be removed until the completion of construction.
- 2. All accidental damage to existing trees that are to be preserved shall be promptly treated as required in accordance with recognized horticultural practices and the instructions of the professional Arborist, Landscape Architect or Horticulturist.
- 3. Broken or badly bruised branches shall be removed with a clean cut. If recommended by the professional Arborist, Landscape Architect or Horticulturist.
- 4. Care shall be exercised by the contractors to protect all overhead limbs and branches from damage by contact with material, machinery or equipment and by damage from engine exhaust.
- 5. Contractors shall protect trees and vegetation against spills or discharge of fuels, lubricating oils, hydraulic fluids, anti-freeze and coolants, calcium chloride, lime and all other similar hydrocarbons, organic chemicals, and other materials which can be harmful.
- 6. When underground utilities are proposed within 5' of a preserved tree trunk, they must be augered if possible.

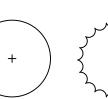


LEGEND

DECIDUOUS EVERGREEN



EXISTING TREES TO BE REMOVED



PHASE II EXISTING PLANTINGS TO BE TRANSPLANTED

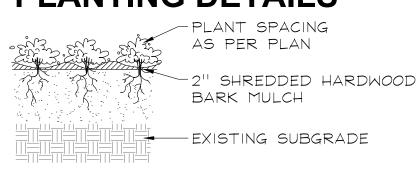
EXISTING TREE INVENTORY

TAG NO.	BOTANICAL NAME	COMMON NAME	DBH	HEALTH/STRUCTURE	Proposed Action
242	Acer platanoides	Norway Maple	13,12	Fair - Vies, Dead Branches	Remove
243	Dead		9	Dead	Remove
244	Picea species	Spruce	9	Poor - Dead Branches	Remove
245	Dead		8	Dead	Remove
246	Taxus species	Yew	4,5,4,4,5	Fair	Remove
247	Taxus species	Yew	5,5,4,4,4,4	Fair	Remove
249	Ulmus pumila	Siberian Elm	12	Fair	Remove
250	Ulmus pumila	Siberian Elm	16	Good	Remove
256	Juglans nigra	Black Walnut	8	Fair	Remove
257	Juglans nigra	Black Walnut	7	Fair	Remove
2991	Ulmus pumila	Siberian Elm	4	Fair	Remove
2992	Ulmus pumila	Siberian Elm	4	Fair	Remove
2993	Juglans nigra	Black Walnut	6	Fair	Remove
2994	Ulmus pumila	Siberian Elm	5,5	Poor - Dead Branches / Split Risk	Remove
2995	Ulmus pumila	Siberian Elm	6	Fair	Remove
2996	Ulmus pumila	Siberian Elm	5	Fair	Remove
2997	Morus alb a	Mulberry	7,3	Fair	Remove
2998	Ulmus pumila	Siberian Elm	10	Poor - Dead Branches	Remove
2999	<i>M</i> orus alb a	Mulberry	6	Fair	Remove
3000	Morus alb a	Mulberry	5,3,4	Poor - Dead Branches / Split Risk	Remove

DECIDUOUS TREES

NOT TO SCALE

PLANTING DETAILS



PERENNIALS AND GROUNDCOVERS

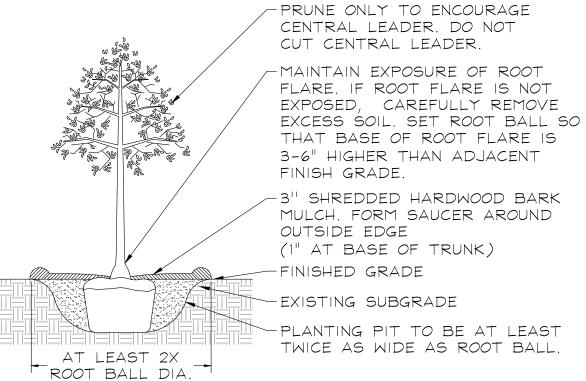
NOT TO SCALE

-AVOID PLACING SOIL OVER ROOT CROWN. SET ROOT BALL 3-6" HIGHER THAN FINISHED -2" SHREDDED HARDWOOD BARK MULCH. FORM SAUCER AROUND OUTSIDE.

EXISTING SUBGRADE

-FINISHED GRADE

DECIDUOUS AND EVERGREEN SHRUBS NOT TO SCALE



EVERGREEN TREES

NOT TO SCALE

-MAINTAIN EXPOSURE OF ROOT FLARE. IF ROOT FLARE IS NOT EXPOSED, CAREFULLY REMOVE EXCESS SOIL. SET ROOT BALL SO THAT BASE OF ROOT FLARE IS 3-6" HIGHER THAN ADJACENT FINISH GRADE. -3" SHREDDED HARDWOOD BARK MULCH. FORM SAUCER AROUND OUTSIDE EDGE. (1" AT BASE OF TRUNK) FINISHED GRADE EXISTING SUBGRADE PLANTING PIT TO BE AT LEAST TWICE AS WIDE AS ROOT BALL. - AT LEAST 2X Root ball dia.

BEGIN TREE PROTECTION

FENCE

PHASE 2 PLANTINGS -

TO BE TRANSPLANTED

PHASE 2 PLANTINGS -TO BE TRANSPLANTED

PHASE 2

LOT 8

PHASE 2

PHASE 3

LOT 2

→ →8" MIN. DIA. TYP. 6' BOARD ON BOARD FENCE DETAIL SCALE: 1/2" = 1'-0"

PHASE 3

SCALE: 1"=20"

PROTECTION FENCE

BETWEEN POSTS TYP.

-4X4 POST WITH CHAMFERED TOP -1X6 DOG EARED BOARD TYP. 2X4 BOARDS TYP.

NORTH **REVISIONS**

 \mathbf{m}

212 SOUTH MAIN STREET WHEATON, ILLINOIS 60187 PHONE: 630-668-7197 CLIENT / APPLICANT: OAK CREEK CAPITAL PARTNERS, LLC P.O. BOX 716 ST. CHARLES, ILLINOIS 60174 **CIVIL ENGINEER:**

GARY R. WEBER

ASSOCIATES, INC.

LAND PLANNING

ECOLOGICAL CONSULTING

LANDSCAPE ARCHITECTURE

CEMCON, LTD. 2280 WHITE OAK CIRCLE, SUITE 100 AURORA. ILLINOIS 60502-9675

SER

7.21.2017 7.06.2017 6.29.2017

5.10.17 PROJECT NO. JE1508 CHECKED SHEET NO.

CITY PROJECT NUMBER: #17-1000067

1.1 DESCRIPTION OF WORK

The work shall consist of furnishing, transporting and installing all seeds, plants and other materials required for:

- 1. The establishment of trees, shrubs, perennial, annual and lawn areas as shown on Landscape Plan:
- 2. The provision of post-planting management as specified herein; 3. Any remedial operations necessary in conformance with the plans as specified in this document;
- 4. Permits which may be required.

1.2 QUALITY ASSURANCE

- A. Work shall conform to State of Illinois Horticultural Standards and local municipal
- B. Quality Control Procedures:
- 1. Ship landscape materials with certificates of inspection as required by governmental authorities. Comply with governing regulations applicable to landscape materials.
- 2. Do not make substitutions. If specified landscape material is not obtainable, submit to Landscape Architect proof of non-availability and proposal for use of
- 3. Analysis and Standards: Package standard products with manufacturer's certified analysis.

1.3 SUBMITTALS

A. Planting Schedule

Submit three (3) copies of the proposed planting schedule showing dates for each

B. Maintenance Instruction - Landscape Work

Submit two (2) copies of typewritten instructions recommending procedures to be established by the Owner for the maintenance of landscape work for one full year. Submit prior to expiration of required maintenance periods.

Instructions shall include: watering, fertilizing, spraying, mulching and pruning for plant material and trimming groundcover. Instructions for watering, fertilizing and mowing grass areas shall be provided ten (10) days prior to request for inspection for final acceptance. Landscape Architect shall receive copies of all instructions when issued.

- C. Submit two (2) copies of soil test of existing topsoil with recommendations for soil additive requirement to Landscape Architect for review and written approval.
- D. Submit two (2) samples of shredded hardwood bark mulch, erosion control blankets, and all other products and materials as specified on plans to Landscape Architect for review and written approval.
- E. Nursery packing lists indicating the species and quantities of material installed must be provided to the Owner and/or City upon request.

1.4 JOB CONDITIONS

- A. Examine and evaluate grades, soils and water levels. Observe the conditions under which work is to be performed and notify Landscape Architect of unsatisfactory conditions. Do not proceed with the work until unsatisfactory conditions have been corrected in an acceptable manner.
- B. Utilities: Review underground utility location maps and plans; notify local utility location service; demonstrate an awareness of utility locations; and certify acceptance of liability for the protection of utilities during course of work. Contractor shall be responsible for any damage to utilities or property.
- C. Excavation: When conditions detrimental to plant growth are encountered such as rubble fill, adverse drainage conditions or obstructions, notify Landscape Architect before planting.

1.5 GUARANTEES

- A. Guarantee seeded and sodded areas through the specified maintenance period and until final acceptance.
- B. Guarantee trees, shrubs, aroundcover and perennials for a period of one year after date of acceptance against defects including death and unsatisfactory growth, except for defects resulting from neglect by Owner, abuse or damage by others or unusual phenomena or incidents which are beyond Landscape Installer's control.
- C. Native Planting Area Performance Criteria

1st Full Growing Season: 90% of cover crop shall be established. There shall be no bare areas greater than two (2) square feet in seeded areas. At least 25% of vegetation coverage shall be native, non-invasive species. At least 50% of the emergent species, if planted as plugs shall be alive and apparent.

2nd Full Growing Season: All areas with the exception of emergent zones shall exhibit full vegetative cover. At least 50% of the vegetation coverage shall be native, non-invasive species.

3rd Full Growing Season: At least 75% of vegetation coverage shall be native, non-invasive species. Non-native species shall constitute no more than 25% relative aerial coverage of the planted area. Non-native/ Invasive species for this project shall include but are not limited to the following: Ambrosia artemisiifolia \$ trifida (Common \$ Giant Ragweed), Cirsium arvense (Canada Thistle), Dipsacus laciniatus (Cut-leaved Teasel), Dipsacus sylvestris (Common Teasel), Lythrum salicaria (Purple Loosestrife), Melilotus sp. (Sweet Clover), Phalaris arundinacea (Reed Canary Grass), Phragmides australis (Giant Reed), Polygonum cuspidatum (Fallopia japonica) (Japanese Knotweed), Rhamnus cathardica \$ frangula (Common \$ Glossy Buckthorn), Typha sp. (Broadleaf, Narrowleaf, and Hybrid Cattail).

LANDSCAPE WORK PART 2 - PLANT MATERIALS

2.1 LAWN SOD

Provide strongly rooted sod, not less than two (2) years old and free of weeds and undesirable native grasses. Provide only sod capable of growth and development when planted (viable, not dormant) and in strips not more than 18" wide x 4' long. Provide sod composed of a 5-way blend of Kentucky Bluegrass such as: Midnight, Allure, Viva, Washington, Liberty.

2.2 NATIVE PLANTING MIXTURES

Provide fresh, clean, new crop of the species and proportions as specified. Native seed and live plant material shall be obtained from a reputable supplier (approved by Landscape Architect) that has collected from sources east of the Mississippi River within the same EPA Level III Ecoregion as the project site (Central Corn Belt Plains). Any material sourced from outside this ecoregion must be approved by the Landscape Architect prior to installation.

It is the sole responsibility of the Native Landscape Contractor to provide approved seed that meets industry-standard PLS requirements.

A. <u>Temporary Cover Crop</u>:

<u>Botanical Name</u>

Tricticum aestivum

Cover crops shall be installed in all planting areas containing dry mesic, mesic, and wet mesic soils to, stabilize soils, and combat weed pressure during the germination and establishment of the native seeding area.

1bs /AC

10.0 lbs.

For spring plantings use Seed Oats at the specified rate below:

potanical Name	Common Name	105 /AC.
Avena sativa	Seed Oats	30.0 lbs.
For fall or dormant	plantings, use Regreen	at the specified rates below:

Common Name

Regreen

B. Wet Meadow Seed Mixture - Lower slopes of basin

<u>Botanical Name</u>

Grasses

Botanical Name	Common Name	lbs /AC
Grasses and Sedges		
Carex bebbii Carex bicknellii Carex brevior Carex cristatella Carex molesta Carex normalis Carex scorparia Carex stipata Carex vulpinoidea Elymus virginicus Glyceria striata Juncus dudleyi Juncus torreyi Panicum virgatum Scirpus atrovirens Scirpus cyperinus	Bebbs Oval Sedge Bicknells Sedge Plains Oval Sedge Crested Oval Sedge Field Oval Sedge Speading Oval Sedge Pointed Broom Sedge Common Fox Sedge Brown Fox Sedge Virginia Wild Rye Fowl manna grass Dudleys Rush Torreys Rush Switch Grass Dark Green Rush Wool Grass	0.250 0.125 0.250 0.060 0.250 0.015 0.190 0.060 0.250 3.000 0.130 0.020 0.031 3.000 0.060 0.060
Total Grasses and	Sedges:	8.036
Wildflowers/Broadleaves		

	3	
Wildflowers/Broadleaves		
Alsclepias incarnata Bidens cernua Boltonia asteroids	Swamp Milkweed Nodding Bur Marigold False Aster	0.125 0.190 0.031
Chamaecrista fasciculate Euthamia gramnifolia Eupatorium perfoliatum	Partridge pea Grassleaved Goldenrod Common Boneset	0.188 0.300 0.015
Helenium autumnale Iris virginica shrevei	Sneezeweed Blue Flag	0.063 1.000
Mimulus ringens Symphyotrichum novae-angliae	Monkey Flower New England Aster	0.031 0.031 0.250
Pycnanthemum virginianum Rudebeckia fulgida var.sullvantii Zizia aurea	Common Mountain Mint Showy Black-Eyed Susan Golden Alexanders	0.063 0.250 0.500
	Alsclepias incarnata Bidens cernua Boltonia asteroids Chamaecrista fasciculate Euthamia gramnifolia Eupatorium perfoliatum Helenium autumnale Iris virginica shrevei Loebelia siphilitica Mimulus ringens Symphyotrichum novae-angliae Pycnanthemum virginianum Rudebeckia fulgida var.sullvantii	Alsclepias incarnata Bidens cernua Boltonia asteroids Chamaecrista fasciculate Euthamia gramnifolia Eupatorium perfoliatum Helenium autumnale Iris virginica shrevei Loebelia siphilitica Mimulus ringens Symphyotrichum novae-angliae Pycnanthemum virginianum Rudebeckia fulgida var.sullvantii Sneezeweed Blue Flag Great Blue Lobelia Monkey Flower New England Aster Common Mountain Mint Showy Black-Eyed Susan

3.037

21.176

Та	ital Wet Meadow See	d Mixture:	11.073
C. Low Profile	Prairie With Flowers	Seed Mixture -	Upper Basin Slopes

Common Name

Total Wildflowers/Broadleaves:

Bouteloua curtipendula Panicum virgatum Elymus trachycaulus Elymus canadensis Schizachyrium scoparium	Side Oats Grama Prairie Switch Grass Slender Wheatgrass Prairie Wild Rye Little Blue Stem	8.000 0.125 2.000 1.000 6.000
Total Grasses	•	17.125
Wildflowers/Broadleaves		
Allium cernuum Amorpha canescens Asclepias tuberosa	Nodding Wild Onion Lead Plant Butterflyweed	0.190 0.125 0.500

Allium cernuum Amorpha canescens Asclepias tuberosa Asclepias canadensis Astragalus canadensis Coreopsis palmata Echinacea pallida Echinacea purperea Eryngium yuccifolium Lespedeza capitata Liatris aspera Liatris pycnostachya Monarda fistulosa Parthenium integrifolium Penstemon didgitalis Petalostemum candidum Petalostemum purpureum Potentilla arguta Pycanthemum tenuifolium Ratibida pinnata Rudebeckia fulgida var.sullvantii Rudbeckia subtomentosa Symphyotrichum laeve Tradescanthia ohiensis Verbena stricta	Nodding Wild Onion Lead Plant Butterflyweed Whorled Milkweed Canada Milk Vetch Prairie Coreopsis Pale Purple Coneflower Purple Coneflower Rattlesnake Master Round-Headed Bush Clover Rough Blazing Star Prairie Blazing Star Prairie Bergamont Wild Quinine Foxglove Beardtongue White Prairie Clover Purple Prairie Clover Prairie Cinquefoil Slender Mt Mint Yellow Coneflower Showy Black-Eyed Susan Black-Eyed Susan Sweet Black-Eyed Susan Smooth Blue Aster Spiderwort Hoary Vervain	0.190 0.125 0.500 0.063 0.063 0.025 1.000 0.500 0.125 0.250 0.188 0.063 0.016 0.125 0.125 0.031 0.031 0.031 0.125 0.500 0.500 0.63 0.063
Zizia aurea Total Wildflowers/Bro	Golden Alexanders	0.500 4.051
Total Milatiomer 37 Droi	aareayes.	4.051

2.3 GROUNDCOVERS, PERENNIALS AND ANNUALS

Provide plants established and well-rooted in removable containers or integral peat pots and with not less than the minimum number and length of runners required by ANSI Z60.1 for the pot size shown or listed.

2.4 TREES AND SHRUBS

A. Name and Variety: Provide nursery grown plant material true to name and

Total Lo Pro Prairie Seed Mixture:

- B. Quality: Provide trees, shrubs and other plants complying with the recommendations and requirements of ANSI Z60.1 "Standard for Nursery Stock" and as further specified.
- C. Deciduous Trees: Provide trees of height and caliper listed or shown and with branching configuration recommended by ANSI Z60.1 for type and species required. Provide single stem trees except where special forms are shown or listed. Provide balled and burlapped (B&B) deciduous trees.
- D. Deciduous Shrubs: Provide shrubs of the height shown or listed and with not less than the minimum number of canes required by ANSI Z60.1 for the type and height of shrub required. Provide balled and burlapped (B\$B) deciduous shrubs.
- E. Coniferous Evergreen: Provide evergreens of the sizes shown or listed. Dimensions indicate minimum spread for spreading and semi-spreading type evergreens and height for other types. Provide quality evergreens with well-balanced form complying with requirements for other size relationships to the primary dimension shown. Provide balled and burlapped (B\$B) evergreen trees and containerized shrubs.
- F. Inspection: All plants shall be subject to inspection and review at the place of growth or upon delivery and conformity to specification requirements as to quality, right of inspection and rejection upon delivery at the site or during the progress of the work for size and condition of balls or roots, diseases, insects and latent defects or injuries. Rejected plants shall be removed immediately from the site.

2.5 PLANTING SOIL MIXTURE

Provide planting soil mixture consisting of clean uncompacted topsoil (stockpiled at site) for all planting pits, perennial, annual and groundcover areas. Topsoil shall be conditioned based on any recommendations resulting from the soil test in 1.3.C.

2.6 EROSION CONTROL

- A. Lawn Seed Areas Erosion Control Blanket: Futerra Environet, or equivalent
- B. Native Areas Erosion Control Blanket: North American Green S150, or equivalent approved equal
- C. Shoreline and Sloped Berm Areas Erosion Control Blanket: North American Green SC150, or approved equal. To be installed per manufacturer's recommendations.

2.7 MULCH

Provide mulch consisting of shredded hardwood. Provide sample to Landscape Architect for approval prior to ordering materials.

LANDSCAPE WORK PART 3 - EXECUTION

3.1 PLANTING SCHEDULE

At least thirty (30) days prior to the beginning of work in each area, submit a planting schedule for approval by the Landscape Architect.

3.2 PLANTINGS

A. Soddina New Lawns

- 1. Remove existing grass, vegetation and turf. Dispose of such material legally off-site, do not turn over into soil being prepared for lawns.
- 2. Till to a depth of not less than 6"; apply soil amendments as needed; remove high areas and fill in depressions; till soil to a homogenous mixture of fine texture, remove lumps, clods, stones over 1" diameter, roots and other extraneous matter. Dispose of such material legally off-site.
- 3. Sodded areas shall receive an application of commercial fertilizer at the rate of 10 lbs. per 1,000 sq. ft. and shall have an analysis of 16-8-8.
- 4. Lay sod within 24 hours from time of stripping.
- 5. Lay sod to form a solid mass with tightly fitted joints. Butt ends and sides of sod strips; do not overlap. Stagger strips to offset joints in adjacent courses. Work from boards to avoid damage to subgrade or sod. Tamp or roll lightly to ensure contact with subgrade. Work sifted soil into minor cracks between pieces of sod; remove excess to avoid smothering of adjacent grass.
- 6. Water sod thoroughly with a fine spray immediately after planting.

B. Seeding New Lawns

- 1. Remove existing grass, vegetation and turf. Dispose of such material legally off-site. Do not turn over into soil being prepared for lawns.
- 2. Till to a depth of not less than 6"; apply soil amendments; remove high areas and fill in depressions; till soil to a homogenous mixture of fine texture, remove lumps, clods, stones over 1" diameter, roots and other extraneous matter. Dispose of such material legally off-site.
- 3. Seeded lawn areas shall receive an application of commercial fertilizer at the rate of 5 lbs. per 1,000 sq. ft. and shall be 6-24-24. Fertilizer shall be uniformly spread and mixed into the soil to a depth of 1" inches.
- 4. Do not use wet seed or seed which is moldy or otherwise damaged in transit or storage.
- 5. Sow seed using a spreader or seeding machine. Do not seed when wind velocity exceeds five (5) miles per hour. Distribute seed evenly over entire area by sowing equal quantity in two directions at right angles to each other.
- 6. Sow not less than specified rate.
- 7. Rake lawn seed lightly into top 1" of soil, roll lightly and water with a fine spray.
- 8. After the seeding operation is completed, spray a wood fiber mulch (Conweb 2000 with tacifier or approved equal) over the entire grassed area at the rate of 2,000 lbs. per acre. Use a mechanical spray unit to insure uniform coverage. Exercise care to protect buildings, automobiles and people during the application of the mulch.

C. Seeding Native Areas

- 1. The period for planting prairie seed shall be from April 1 to June 15 or September 15 to just before the first frost. Seeding outside of these timeframes must be approved by the landscape architect.
- 2. The General Contractor and Native Landscape Contractor shall be responsible for performing all work necessary to achieve and maintain an acceptable seedbed prior to seeding. All areas must be properly prepared before seeding begins. Equipment having low unit pressure ground contact shall be utilized within the planting areas.
- 3. If present, compacted soils shall be disked or raked prior to seeding. Remedial measures for the access area may, at the direction of the Wetland Consultant, involve ripping from 12 to 18 inches of the soil horizon prior to
- 4. Prior to seeding, planting areas shall have at least twelve inches of clean un-compacted topsoil. Clumps, clods, stones over 2" diameter, roots and other extraneous matter shall be removed and disposed of legally off-site.
- 5. Granular mycorrhizal innoculants shall be installed with the seed mix at a rate of 40lbs/ acre. Inoculant can be banded under seed, worked into seed or added into spray tanks. Native areas shall not receive fertilizer.
- 6. Contractor shall be solely responsible for the proper handling and storage of the seed according to the best seed handling and storage practices, including fungicide treatments and stratification considerations. Owner shall make no compensation for damage to the seed because of improper storage, cleaning, threshing, or screening operations.
- 7. Except where site conditions preclude their use, seeding shall be performed using a Truax drill, Truax Trillion seeder, or comparable equipment designed specifically for installation of native seed. For areas where site conditions preclude the use of specialized equipment, seed may be installed through hand broadcasting and followed by light raking. Hand broadcast seed shall be spread at twice the specified rate. Other methods of seed installation may be used with prior approval from the Landscape Architect.
- 8. Prior to starting work, all seeding equipment shall be calibrated and adjusted to sow seeds at the proper seeding rate. In general, the optimum seeding depth is 0.25 inch below the soil surface. Areas where the seed has not been incorporated into the soil to the proper depths will not be accepted, and no compensation for materials or labor for the rejected work will be made by the
- 9. Seeding and soil tracking/firming shall not be done during periods of rain, severe drought, high winds, excessive moisture, frozen ground, or other conditions that preclude satisfactory results.
- 10. Wet mesic and emergent areas shall be planted, and seed allowed to germinate (if possible), prior to flooding with significant amounts of water. Any areas of significant permanent water located within the planting area will receive live plugs in lieu of seed.
- 11. After the seeding operation is completed, install erosion control blanket per manufacturer's specifications.
- 12. Emergent plugs shall be planted in natural groupings within designed areas containing saturated soils or shallow inundation. Plants within groupings shall be planted at 2 foot centers.
- 13. Emergent plugs shall not be planted less than the specified rate and shall be protected with goose exclosures surrounding all natural groupings of plugs.

E. Groundcover and Perennial Beds

Groundcover, perennials, and annuals shall be planted in continuous beds of planting soil mixture a minimum of 8" deep. Install per spacing indicated on plan.

F. Trees and Shrubs

1. Set balled and burlapped (B\$B) stock plumb and in center of pit or trench with top of ball at an elevation that will keep the root flare exposed upon backfill and mulching. Remove burlap from top and sides of balls; retain on bottoms. When set, place additional topsoil backfill around base and sides of ball and work each layer to settle backfill and eliminate voids and air pockets. When excavation is approximately 2/3 full, water thoroughly before placing remainder of backfill. Repeat watering until no more is absorbed. Water again after placing final layer of backfill.

- 2. Dish top of backfill to allow for mulching. Provide additional backfill berm around edge of excavations to form shallow saucer to collect water.
- 3. Mulch pits, trenches and planted areas. Provide not less than 2" thickness of mulch and work into top of backfill and finish level with adjacent finish grades.
- Maintain exposed root flare at all times. 4. Prune only injured or dead branches from flowering trees, if any. Protect

central leader of tree during shipping and pruning operations. Prune shrubs to

5. Remove and replace excessively pruned or ill-formed stock resulting from

retain natural character in accordance with standard horticultural practices.

- 6. The Contractor shall be wholly responsible for assuring that all trees are planted in a vertical and plumb position and remain so throughout the life of this contract and guarantee period. Trees may or may not be staked and guyed depending upon the individual preference of the Contractor; however, any bracing procedure(s) must be approved by the Owner prior to its installation.

3.3 INITIAL MAINTENANCE

- A. Begin maintenance immediately after planting, continuing until final acceptance. A minimum of thirty (30) days.
- B. Maintain planted and seeded areas by watering, rolling/regrading, replanting and implementing erosion control as required to establish vegetation free of eroded or
- C. Compensatory Storage and Native Planting areas are to be mowed only once per spring during the initial three year establishment period.

3.4 NATIVE LANDSCAPED AREAS CONTINUED MONITORING # MAINTENANCE

A. Monitoring

The Owner shall notify the County upon completion of plantings. The Owner's Environmental Specialist shall inspect the plantings and provide the County with a copy of the planting locations, species, and quantities for verification by the County.

The Owner's Environmental Specialist shall inspect the plantings at least twice per year during the three-year term of the Establishment and Maintenance Cash Bond or Letter of Credit, to determine compliance with the minimum annual performance criteria (See 1.5C Guarantees). A monitoring report will be provided to the County by January 31st following each growing season.

B. Maintenance:

First Season

With the exception of the emergent area, native seeding areas should be mowed to a height of 6" to control annual nonnative and invasive species early in the growing season. Mowing, including weed whipping, should be conducted during prior to weed seed production. Mowing height and timing may need to be adjusted per target species. Small quantities of undesirable plant species, shall be controlled by hand pulling prior to the development and maturity of the plant. Hand removal shall include the removal of all above-ground and below-ground stems, roots and flower masses prior to development of seeds. Herbicide should be applied as necessary by a trained and licensed operator that is competent in the identification of native and nonnative herbaceous plants. Debris and litter shall be removed from the native areas and storm structures shall be inspected and maintained as necessary.

Second Season

Control of undesirable plant species during the second growing season shall consist primarily of precise herbicide application. Mowing and weed whipping shall be conducted as needed during the early growing season and as needed to a height of 6 to 8 inches to prevent annual weeds from producing seed. Debris and litter shall be removed from the native areas and storm structures shall be inspected and maintained as necessary.

Third Season

Seasonal mowing and herbicide will continue as above but should be reduced over time. Debris and litter shall be removed from the native areas and storm structures shall be inspected and maintained as necessary. At the completion of the third growing season (dependent on fuel availability; dominance of graminoid species; and favorable weather conditions), fire may be introduced to the planted areas as the primary management tool.

State and local permits shall be required prior to controlled burning. Burning shall be conducted by trained professionals experienced in managing smoke in urban environments.. Prior to a controlled burn, surrounding property owners as well as local fire and police departments shall be notified. A burn plan detailing preferred wind direction and speed, location of fire breaks, and necessary personnel and equipment shall be prepared and utilized in planning and burn implementation.

The initial burn shall be dependent on fuel availability which is directly related to the quantity and quality of grasses contained within the plant matrix. Timing of the burn shall be determined based on results of the annual monitoring indicating species composition of the management area and other analysis of management goals. Generally, burns shall be scheduled from spring to fall on a rotational basis. Burn frequency shall also be dependant on the species composition within the management area. Generally, a new prairie restoration area shall be burned annually for two years after the second or third growing season after planting and then every 2-3 years thereafter, burning 50-75% of the area.

C. Long Term Wetland and Prairie Management/Maintenance

A final compliance report and Long-Term Operation and Maintenance Plan shall be submitted by the Developer/Owner's Environmental Specialist no less than 60 days prior to the expiration of any landscape Cash Bond or Letter of Credit posted for the native areas. Final acceptance and release shall be determined by the County or Municipality upon inspection of the site to verify compliance.

The Long -Term Operation and Maintenance Plan shall be written to include guidelines and schedules for burning, mowing, application of herbicide, debris/litter removal and inspection schedule for storm structures and sediment removal.

pavements clean and work areas and adjoining areas in an orderly condition.

3.5 CLEAN UP AND PROTECTION

- A. During landscape work, store materials and equipment where directed. Keep
- B. Protect landscape work and materials from damage due to landscape operations, operations by other trades and trespassers. Maintain protection during installation and maintenance periods. Treat, repair or replace damaged landscape work as directed by Landscape Architect.

3.6 INSPECTION AND ACCEPTANCE

- A. The Landscape Architect reserves the right to inspect seeds, plants, trees and shrubs either at place of growth or at site before planting for compliance with requirements for name, variety, size, quantity, quality and mix proportion.
- B. Supply written affidavit certifying composition of seed mixtures and integrity of plant materials with respect to species, variety and source.
- C. Notify the Landscape Architect within five (5) days after completing initial and/or supplemental plantings in each area.

D. When the landscape work is completed, including maintenance, the Landscape Architect will, upon request, make a final inspection to determine acceptability. After final acceptance, the Owner will be responsible for maintenance.



GARY R. WEBER ASSOCIATES, INC. LAND PLANNING ECOLOGICAL CONSULTING LANDSCAPE ARCHITECTURE 212 SOUTH MAIN STREET

WHEATON, ILLINOIS 60187

PHONE: 630-668-7197

CLIENT / APPLICANT: OAK CREEK CAPITAL PARTNERS. LLC P.O. BOX 716 ST. CHARLES, ILLINOIS 60174

CIVIL ENGINEER: CEMCON, LTD. 2280 WHITE OAK CIRCLE, SUITE 100 AURORA, ILLINOIS 60502-9675

0

<

C

1

S

C

S

Ш

7.21.2017 7.06.2017 6.29.2017

5.10.17 PROJECT NO. JE1508 GFB DRAWN **CHECKED** JCT SHEET NO.

REVISIONS



CITY PROJECT NUMBER: #17-1000067